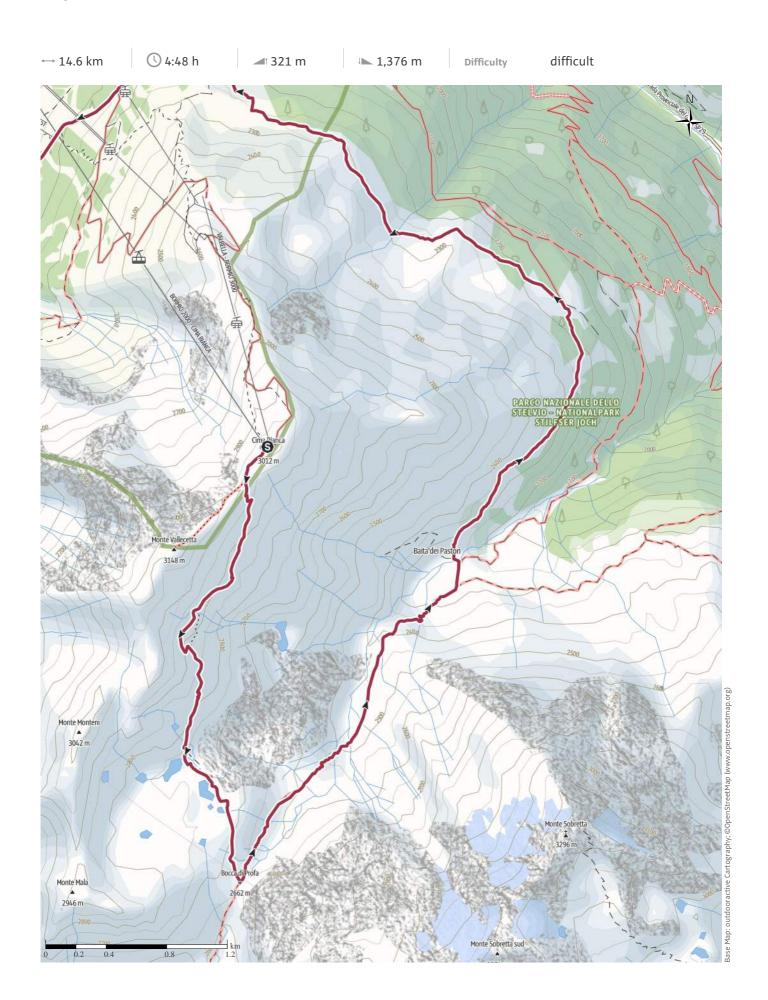


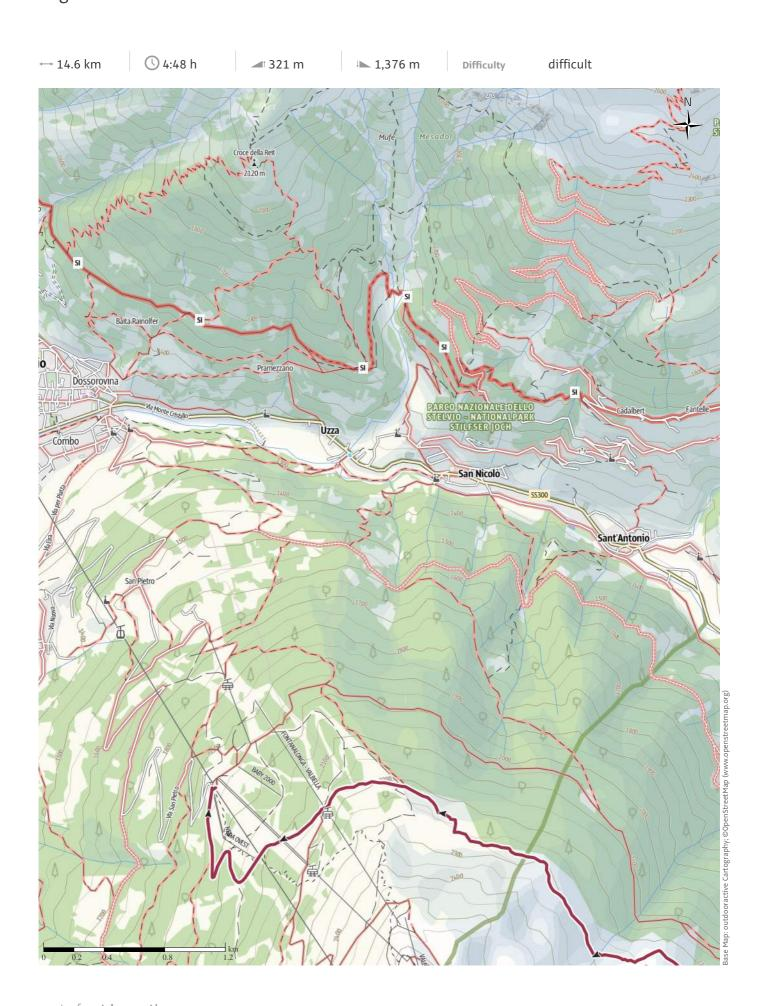


## outdooractive



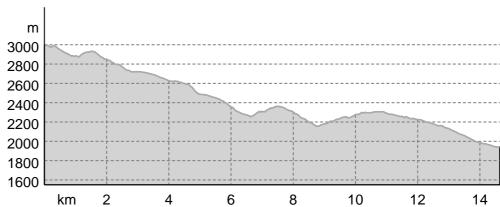


## outdooractive



### outdooractive





#### route data **Hiking route** Difficulty difficult Distance 14.6 km Stamina 4:48 h Technique Duration Altitude Ascent 321 m 2,997 m 1376 m Descent 1,941 m



#### More route data

**Properties** 

Scenic Cultural/historical interest

Flora



#### **Valdisotto Tourism**

Update: March 25, 2024



Source
Valtellina Outdoor
23100 Sondrio
Sondrio
info@valtellinaoutdoor.it
https://www.valtellinaoutdoor.it

Starting from Bormio 3000, which can be reached by cable car from Bormio opening times available from Tourist Offices, take path S541 and, passing via Bei Laghetti, you arrive at the junction of Bocca di Profa where you continue on path S518. After crossing the

stream near the Baita del Pastore, the track joins path S542 and continues until you reach Sobrettina. From here a wide path, mostly flat but with some uphill and downhill stretches, leads to La Rocca. Crossing the ski slopes, continue along path S543.1 to Comane and then descend to Bormio 2000 from where the cable car returns to Bormio. The walk passes numerous streams and small lakes, especially in the Valle di Profa. The descent to Bormio offers sweeping views of the valley and the typical vegetation of the alpine pastures.

#### Author's recommendation

Bei Laghetti and the lakes of Profa. There are in total ten lakes and microlakes, hidden among the rocky crags to the northwest of the pass. In addition to the Bei Laghetti, the largest lake, the Lago delle Tre Motte, is visible from the Bocca di Profa. Next largest are the lakes of Stelu', Brodech and Pian Poirif.

#### **Additional information**

.....

### outdooractive

### Laghi di Profa

#### Map

Bike and Trekking Map Alta Valtellina n° 4

#### **Turn-by-turn directions**

Starting point / trailhead

Bormio 3000

**Coordinates:** 

DD: 46.420743, 10.410987

DMS: 46°25'14.7"N 10°24'39.6"E

UTM: 32T 608424 5141763

w3w: ///pineapple.bombarded.blasted

Point of arrival

Bormio 2000

Turn-by-turn directions

Piatta - Dossaccio - Brusafol - Pradibello - Cluss -

Lecina - Boero

**Protected areas** *7* 



Parco nazionale

Parco nazionale dello Stelvio

#### Takeaway route for iPhone and Android



Scan QR code, save this route offline, share with friends and more...

#### Website

https://www.valtellinaoutdoor.it/s/3 vsmCt



## outdooractive



Bei laghetti e laghi di Profa Photo: Valdisotto Tourism, Valtellina Outdoor



Laghi di Profa Photo: Valdisotto Tourism, Valtellina Outdoor



Photo: Valdisotto Tourism, Valtellina Outdoor



# outdooractive

Railway station

### Legend

Topography		Topographic signs	
φ .	Wood, forest	<b>^</b> 1	Summit cross
<u> </u>	Moor, swamp, marsh	• 🛆	Elevation point
• •	Heath	}{}	Rock
100		<b>'</b> X'	Cave
	Residential area with single building	<u> </u>	Church
	Industrial area with single building Cemetery	<b>*</b>	Chapel
		t <sup>†</sup> t	Cemetery
	Golf course	<b>#</b>	Palace/Castle
			Abbey
	Sportsfield, stadium	•	Monument
	Stadium	ដា	Ruin
	Open-air pool	*	Mine
• • • •	Vineyard	∅ *	Cairn
DER TO	Petrograph	" <b>I</b> " ∄	Broadcasting tower
	Country border	<b>†</b>	Windwheel
	State border	<b>⊕</b> ¥	Water-/windmill
	District border	**	Viewpoint
900	Contour line		
	Special use area		
_	Nature reserve		
Road and track		T:0 1 9	
Road and track		Lifts and railway	
A7	Motorway	——————————————————————————————————————	Ropeway lift
B309	Highway	— <u>ā</u> —	Gondola lift
L333	Statal road	<b>─</b> ₩	Chairlift
OA8	Road	<del></del>	Ski-, draglift
	Main agricultural road		Aerial ropeways
	Agricultural road		Railway
	Trail		Suburban train
	Via Ferrata		Subway
			Tram

part of **outdooractive** 7/7